



## **Standard Components**

- LN-60/160
- Battery BDC72 2 pieces
- Battery charger CDC77
- Power cable EDC113A/113C etc.
- Wiping cloth
- Instruction manual : Read this first
- Laser caution sign-board
- Carrying case
- Carrying strap
- 360° prism kit
- Export restrictions card (Be sure to read)

## **Accessories (optional accessories)**





360° Prism ATP2

Hand grip SB190





(LN-160 Only)

Car battery cable EDC213 Candy mirror CM-7PPO





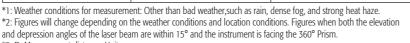
360° Prism protector ATP guard

Backpack SC251

- - - Specifications may vary by region and are subject to change without notice.
    - Bluetooth®word mark and logos are registered trademarks owned by Bluetooth SIG, Inc. and any use of such marks by Topcon is under license - Other trademarks and trade names are those of their respective owners.



Model	LN-60	LN-160	
Measuring range			
	0.9 to 130m *1 (When using ATP2/ATP2SII)		
Distance	0.9 to 50m *1 (When using CM-7PPO)		
Vertical angle	+55° to - 32°		
Measurement accuracy	Distance accuracy: (3.0 + 2ppm X D)mm*2*3 Angle accuracy: 5"		
Self-leveling			
Leveling range	±	3 °	
Inclination compensation	Hydraulic dual-axis inclination		
Method	Hydraulic dual-axis inclination sensors		
Compensation range	± 6'		
Motor			
Motion range	360° (Horizontal)		
Maximum rotation Speed	60° / second (10 rpm)		
Guide light			
Light source	LED (Red 626nm/ Green 524nm)		
Visible range	Horizontal > 8° (7m@50m distance)		
Laser plummet		Yes	
Light source	N/A	Laser diode	
Wavelength		635mm	
Laser class		Class 2	
Communication			
Wireless LAN	Supports 802.11 n/b/g		
Communication distance	100m		
Bluetooth	Version Bluetooth 5.0		
Power class	Class 1.5		
Usable range	to 130m *4*5		
Power supply			
Power source	Rechargeable Li-ion battery BDC72		
Operating time	Approx. 6 hours (continuous use, at 20°C)		
External power supply port	N/A	Yes	
Dimensions	185 (W) x 198 (	(D) x 322 (H)mm	
Weight (including battery)	Approx. 4.0 kg	Approx. 4.1 kg	
Environmental resistance			
Operating temperature	-20 to + 50 °C (no condensation)		
Storage temperature	-30 to + 60 °C (no condensation)		
Dustproof/Waterproof	IP65		
Machine control support	N/A	Yes	
Software	Toplayout (Android Device only)	TopLayout / Topcon Field Topcon Digital Layout Pocket 3D	



\*3: D: Measurement distance; Unit: mm \*4: Paired with designated controllers, with instrument height to be more than 1.5m, no obstacles (like building structures, trees or vehicles) causing interrupting/reflecting radio wave, few sources of radio emissions/interference in the

\*5: Usage range could be shorter depending on specifications of Bluetooth device to communicate.

**Your local Authorized Dealer is:** 

near vicinity of the instrument, no rain.







## **TOPCON CORPORATION**

75-1 Hasunuma-cho, Itabashi-ku, Tokyo 174-8580, Japan www.topcon.co.jp

<Contact to>

## TOPCON POSITIONING ASIA (MALAYSIA) SDN. BHD.

Registration No. 201901043929 (1353259-V) No. 6, Jalan Pensyarah U1/28, Hicom-Glenmarie Industrial Park, 40150 Shah Alam, Selangor Darul Ehsan Email: mys\_survey\_sales@topcon.com https://www.topconpositioning.asia/sa/en


©2025 Topcon Corporation All rights reserved. P-351-1 TPM






## **LN-60/160** series

**Layout Navigator** 





Expanded range of measurement! Even sharp inclines are handled with ease

- Reduce working hours
- Easy guidance
- Android device as controller

**Easy to improve your** 

Easy instrument set up with Self-leveling

stake-out work!

- Work long hours with peace of mind! Equipped with an external power supply port \*
- Equipped with Laser plummet \*
- \*Option for LN-160 only

## **Easy and fast!**Anyone can do stake-out work!



## Simple, Easy and straightforward operation



## Easy instrument set up with **Self-leveling**

After the Power is turned ON, the instrument automatically starts leveling itself. No need to check the bubble level for the installation.







## **Easy guidance**

The Guide light guides operator to recognize the stake-out line with clearly visible Green and



Green light









Red light

# +55°

## **Expanded range of measurement! Even sharp inclines are handled with ease**

The tilt angle area has been expanded, with a maximum elevation angle of +55°, and a maximum depression angle of -32°. The measurement range is 260 m in diameter, ensuring sufficient working space for everything from ICT with construction machinery to stakeouts for civil engineering.



## Android device as controller

Android device can be used as a controller of the instrument and measurement.

The exclusive control software, "TopLayout" is a free software. Transferring the design coordinate data and the results between Android device and computer can be done by e-mail or cloud service.



## **Reduce working hours**

The location of the prism is displayed on the mobile phone in real-time smoothly. (Update rate is 20 times per second)



## Usage times 120% longer compared with conventional models! Allows for 6 hours of continuous use per 1 battery

Improve energy use of the battery and increase continuous use time. Two batteries are included, so you can use it all day long as an reliable products.





## **Control Software for Android Device, "TopLayout"**



## **TopLayout**

A free software, downloadable from Google Play, controls Instrument orientation measurement, Topographic measurement, Layout operation/guidance, data transfer.













## **LN-160 Unique Features**

## Advanced model compatible with machine control and various software!!

- Laser Plummet
  External power supply port
  Machine Control Support
- Supported software TopLayout / Topcon Field / Topcon Digital Layout / Pocket 3D



## **Use for long hours with confidence! Equipped with an external power supply port**

Equipped with an external power supply port. It is now possible to supply power to places without electrical outlets, such as construction sites, so you can use it with confidence during long periods of continuous work without any downtime.

